Urban Connected Automated Shuttle Systems (UCASS) & Smart Mobility

Apr. 2021, Sejong Smart City International Forum

Young-Jun MOON, Ph.D.

The Korea Transport Institute (KOTI) ISO/TC204 WG17 Convenor



Transport Issues

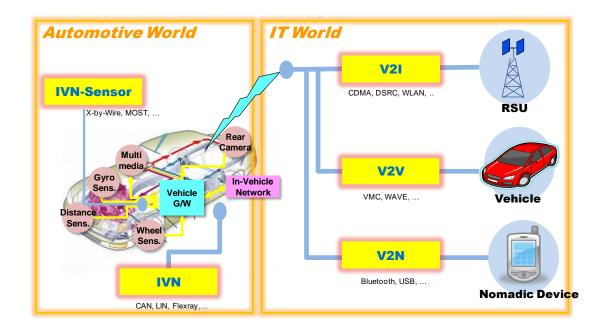
Sustainable Transport

- > To be Safe, Accessible, Affordable, & Environment Friendly
- Paradigm Shifts for Reducing
 - ✓ Congestion, Road Accidents, Emissions & Air Pollutions, Health Problems
 - ✓ by
 - Avoiding the Needs to Travel by Driving Alone
 - Shifting to Sustainable Transport Modes
 - Improving Efficiency of All Transport Modes



Vehicle to Infrastructure Connectivity

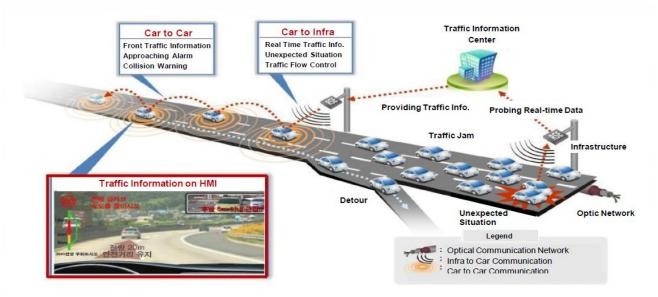
- Vehicle & ICT Convergence for V2X (V2I, V2V, V2N, V2P) Connectivity
- Cooperative Intelligent Transport Systems (C-ITS)





Cooperative ITS (C-ITS)

- Cooperative ITS (C-ITS) Pilot Project in Korea for V2X Connectivity
 - Focusing Safety, Promoting Mobility & Sustainability (Green Transport)
 - Next Generation ITS to provide a service on the open platform utilizing Big Data
 - Sejong-Yusung (Pilot until 2017), Seoul & Jeju (2018-2019), Ulsan & Gwangju (2020), etc.





Digitalization Infrastructure

Challenges of a resilient investment environment for transport systems

Intelligent Transport Systems (ITS) (1990s-2010s)

Information Collection & Provision

- Vehicle Detection System (VDS)
- Road Surveillance & Monitoring
- Variable Message Signs (VMS)

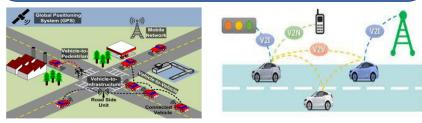




Cooperative ITS (C-ITS) (2020s-2040s)

Information Collection & Provision

- Digital Infrastructure by ICT (V2X)
 - Mobile & Nomadic Devices
- Big Data & Al for Connected & Automated Driving







- Two Tracks for CADS
 - Passenger Car: High Speed & Designated Motorways
 - Level 3 being in the Market around mid-2020 by OEM
 - Public & Shared : Low Speed & Urban Mobility (e.g. UCASS in Sejong)
 - Level 4 (Driverless) being in the Market before 2020 by SME





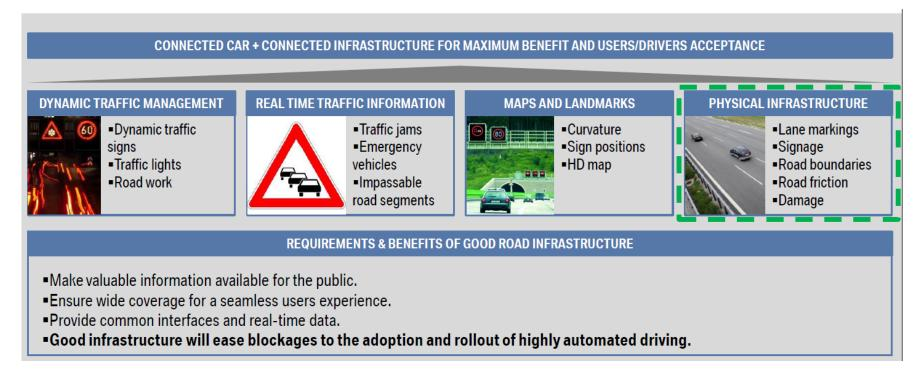
UCASS in Sejong



- ➤ Infrastructure Requirements for CADS
 - ✓ Physical Infrastructure
 - Vertical & Horizontal Alignment, Lanes, Pavements, etc.
 - ✓ Digital Infrastructure
 - Digital Signages, Traffic Information, etc.
 - V2X Communication Systems, IoT, Road Sensors, etc.
 - HD Local Dynamic Map & Positioning, etc.
 - ✓ Logical Infrastructure
 - Highway Traffic Management Systems based on Big Data & Al
 - Double Capacity: 3,600vphpl (or 7,200vphpl ?)
 - Accident and Fatality Zero, Carbon Free, etc.
 - Traffic Control and Management Systems in Urban Networks
 - Traffic Signal Control Systems
 - Mobility All Transit (e.g. Mobility as a Service, Mobility on Demand)



- L3: C-ITS Infrastructure
 - Connected Vehicle & Infrastructure: V2I & V2V



Sources: AUVSI 2014, San Francisco



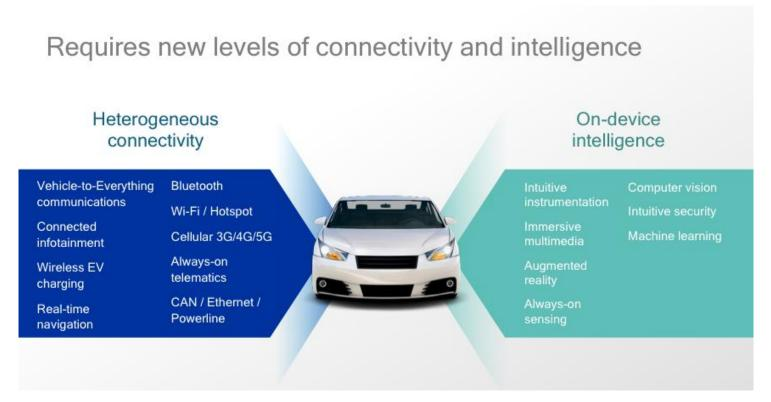
- L4 : Automated ITS (A-ITS) Infrastructure
 - Al based Traffic Management & Control



Sources: AUVSI 2014, San Francisco



V2X Issues for Connected & Automated Driving (CAD)



Sources: Qualcomm, 2016



V2X Issues for Connected & Automated Driving

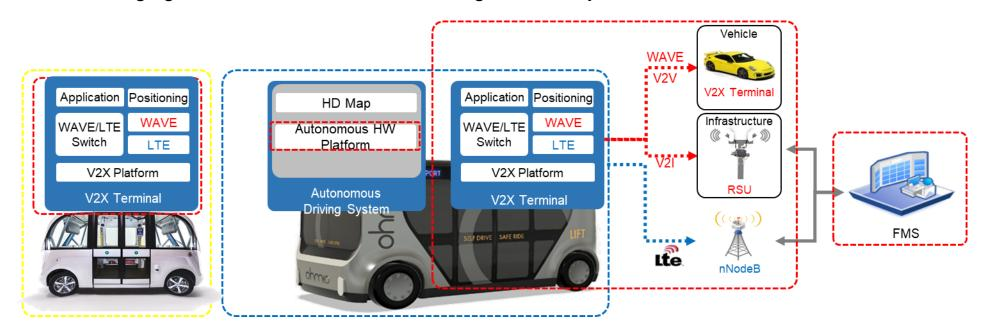


Sources: Qualcomm, 2016



Smart Mobility in Smart City

- > Urban Connected Automated Shuttle Systems (UCASS) in Sejong
 - A User-Centric Approach to Mobility-as-a-Service
 - Enabling real-time (on-demand), door-to-door, multi-modal transport services
 - Bringing convenience, time & cost savings to mobility users



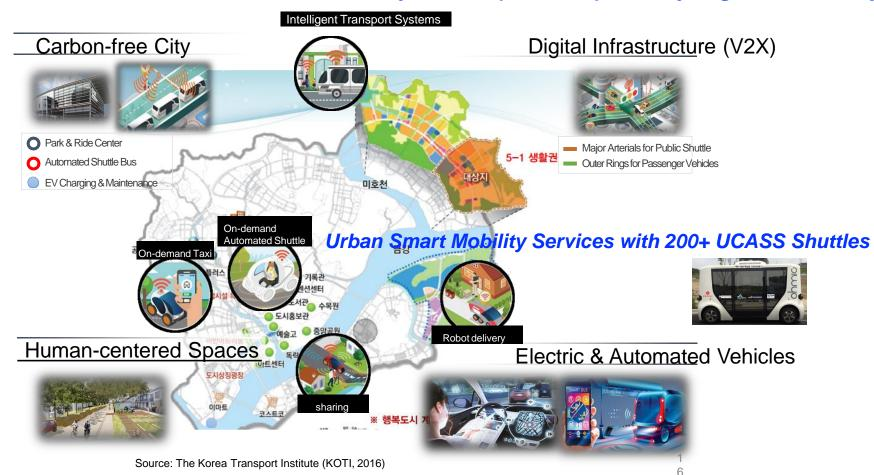


Smart Mobility in Smart City



Smart Mobility in Smart City

> Urban Connected Automated Shuttle Systems (UCASS) in Sejong, Smart City



What to be Issued?

- Infrastructure for CADS & UCASS
 - > Physical, Digital, & Logical Infrastructure towards C-ITS & A-ITS
 - Big Data & Al for L3 & L4
 - Urban Traffic Management & Control System
- ◆ Digital Infrastructure for V2X by DSRC (WAVE) vs. V2X by Cellular
 - > Dominated or Shared?
 - Who pays the V2X infrastructure?
 - > Who pays communication charges & How much it will be?



Thank you very much!

Young-Jun MOON, Ph.D.

The Korea Transport Institute (KOTI)
ISO/TC204 WG17 Convenor

yjmoon@koti.re.kr

